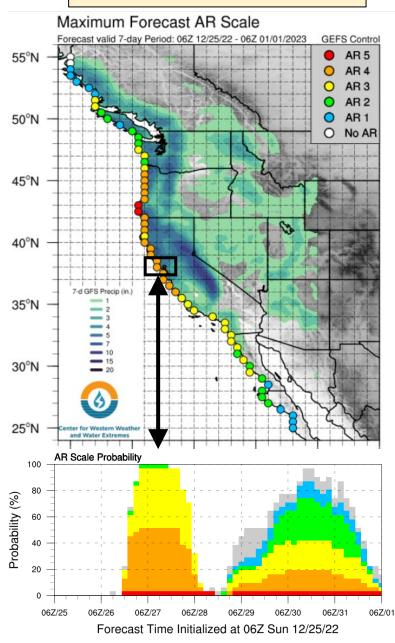
US Model



European Model Maximum Forecast AR Scale Forecast valid 7-day Period: 00Z 12/25/22 - 00Z 01/01/2023 **EPS** Control AR 5 55°N O AR 4 AR 3 0 AR 2 0 50°N AR 1 0 O No AR 45°N 40°N 7-d ECMWF Precip (in 35°N -- 10 - 15 30°N 3 25°N AR Scale Probabilit 100 Probability (%) 00Z/0 00Z/25 00Z/26 00Z/27 00Z/28 00Z/30 00Z/31 00Z/29

Forecast Time Initialized at 00Z Sun 12/25/22



AR Situational Awareness

Two ARs forecast to hit CA next week. 1st one on Mon—Wed 2nd on Thur-Sun

First AR:

>90% odds of AR 3 or AR4 in the Bay Area US and Euro models are very similar now

AR1: 0%, AR2: 2% AR3: 55%, AR4: 42% AR5: 1%

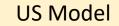
Combined >90% odds of AR3 or AR4 in Bay Area late Mon-Tue

Second AR:

~70% chance of AR2 or AR3 in the Bay Area

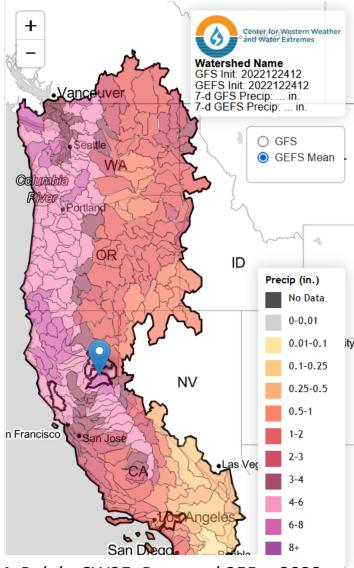
However, the orientation of the IVT in the 2nd AR is mostly parallel to the mountains and thus would be more of a glancing blow. US and Euro models differ in this.

F.M. Ralph, CW3E, Prepared 25Dec2022



West HUC8 FIRO HUC10 AQPI HUC10

7-day GFS/GEFS Precipitation Forecasts

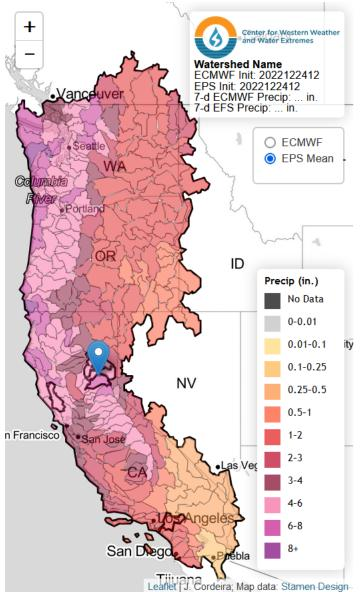


F.M. Ralph, CW3E, Prepared 25Dec2022

European Model

Return to CW3E Homepage.

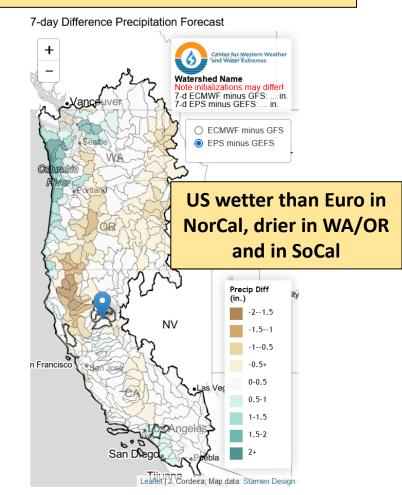
7-day ECMWF/EFS Precipitation Forecast





Center for Western Weather and Water Extremes SCRIPPS INSTITUTION OF OCEANOGRAPHY AT UC SAN DIEGO

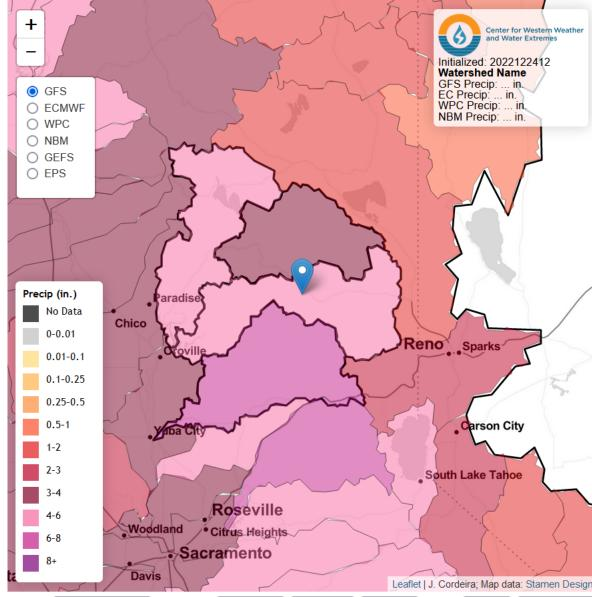
Watershed Scale Precip US and Euro Models -Agree on wet week ahead



Return to CW3E Homepage

West HUC8 FIRO HUC10 AQPI HUC10

7-day Model Precipitation Forecasts



				AT UC SAN	DIEGO
Watershed Informat	ion:				
Watershed Name:	Feather			Situational A	
Watershed ID:	18020	123			
Watershed State(s):	CA			Multi-N	Лode
Watershed Area:	87343	7.77 Acı	res	forecast –	Mide
7-day Mean Areal Precipitation (MAP)					
Model		Initializ	zed	7-day QPF	7-day
GFS (Op)		202212	22412	4.83 in.	351 T
ECMWF (Op)		202212	22412	5.51 in.	401 T
NOAA WPC		202212	22412	5.19 in.	377 T
National Blend		202212	22412	5.61 in.	408 T
GEFS Ensemble Mea	an	202212	22412	5.20 in. ± 1.40	378 T
ECMWF Ensemble Mean		2022122412		5.19 in. ± 0.89	377 T
Daily Mean Areal Pr	ecipitat	ion (MA	P) fe	About 300-500) Thous
Model		Day-1	Da	(TAF) Precip in Middl Same for Nor Fast Branch Middle	
GFS (Op)		0.00	0.0		
ECMWF (Op)		0.00	0.0		
NOAA WPC		0.00	0.0		
National Blend		0.00	0.0	Tatal of 2 faults	

wareness el Precip dle Feather

Center for Western Weather

SCRIPPS INSTITUTION OF OCEANOGRAPHY

and Water Extremes

d	7-day QPF	7-day Volume
412	4.83 in.	351 TAF
412	5.51 in.	401 TAF
412	5.19 in.	377 TAF
412	5.61 in.	408 TAF
412	5.20 in. ± 1.40	378 TAF ±110
412	5.19 in. ± 0.89	377 TAF ±70

Model	Day-1	D
GFS (Op)	0.00	0.
ECMWF (Op)	0.00	0.
NOAA WPC	0.00	0.
National Blend	0.00	0.
GEFS Ensemble Mean	0.00	0.
ECMWF Ensemble Mean	0.00	0.

isand Acre Feet le Fork Feather rth Fork : 150-350 TAF

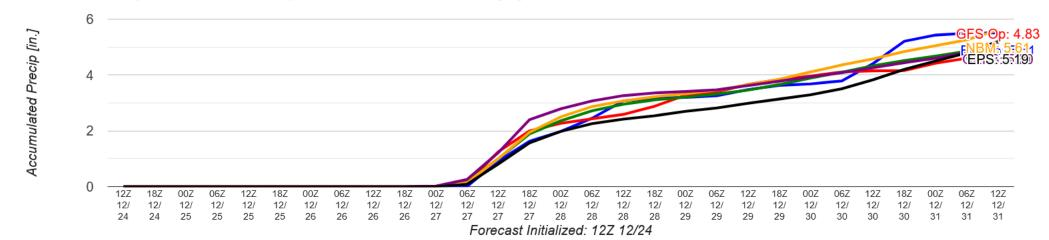
Total of 3 forks: 1 million AF +/- 25%

SEE NWS/CNRFC for Precise Forecasts

F.M. Ralph, CW3E, Prepared 25Dec2022

N California FIRO: Russian North Fork Feather EB North Fork Feather | Middle Fork Feather | Upper Yuba | Santa Ana | Duwamish

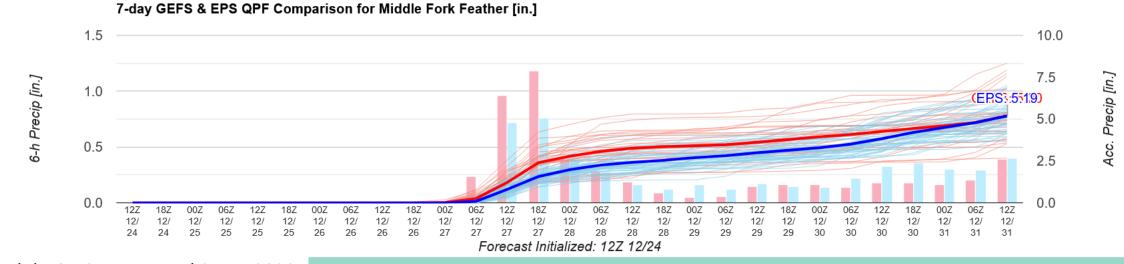
Mulit-Model Forecast Accumulated QPF: Middle Fork Feather Forecast initialized: 12Z 12/24 | Through F168



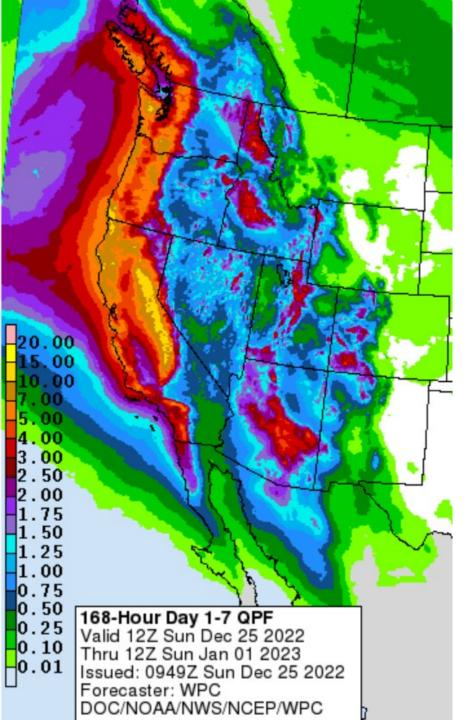
7-day Multi-Model QPF Comparison for Middle Fork Feather [in.]

GEFS and EPS Forecast QPF: Middle Fork Feather Forecast initialized: 12Z 12/24 | Through F168

Refresh Chart Right click here & open in new to save



F.M. Ralph, CW3E, Prepared 25Dec2022



National Weather Service

Weather Prediction Center

014-11	Nerve	0
Site Map	News	Organization

DOC NOAA NWS NCEP Centers: AWC CPC EMC NCO NHC OPC SPC SWPC WP

Excessive Rainfall Discussion

(Latest Discussion - Issued 1554Z Dec 25, 2022)

Day 3

Valid 12Z Tue Dec 27 2022 - 12Z Wed Dec 28 2022

...THERE IS A SLIGHT RISK OF EXCESSIVE RAINFALL FOR THE COASTAL RANGES OF SOUTHERN OREGON DOWN TO SOUTHERN/CENTRAL CALIFORNIA...

A potent low pressure system will continue to advect anomalous

moisture into the West Coast on Tuesday. Pacific moisture associated with an atmospheric river will work its way down the California coast on Tuesday. The upper-level shortwave energy from Monday will open up into a longwave trough as it moves into the Western half of the country. The heaviest rainfall with rates of around 0.1-0.25in/hr will glide down the central California coast Tuesday morning into the afternoon carrying PWATs of around 1-1.5 inches. The greatest flash flooding threat will be over burn scars and urban areas. Freezing temperatures will make their way into the Pacific Northwest and western mountain ranges which will support snowfall in the northern Cascades and Sierra. A 40-50kt low level jet will weaken as the day goes on and the axis of precip shifts southward.

Kebede

Warm storm sequence overall (normal for AR storms to be warm) Most watersheds will see >50% of precipitation over the next 7 days as rain



Rain-Snow fractions

