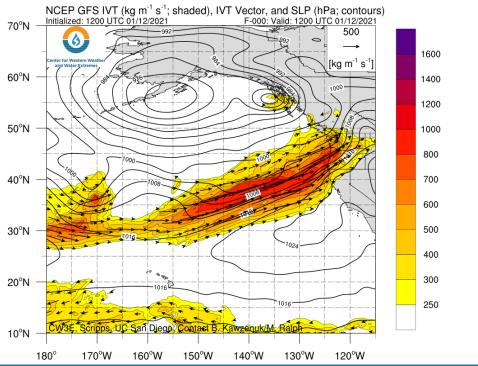
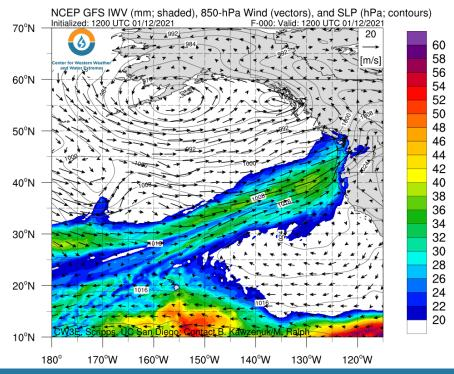
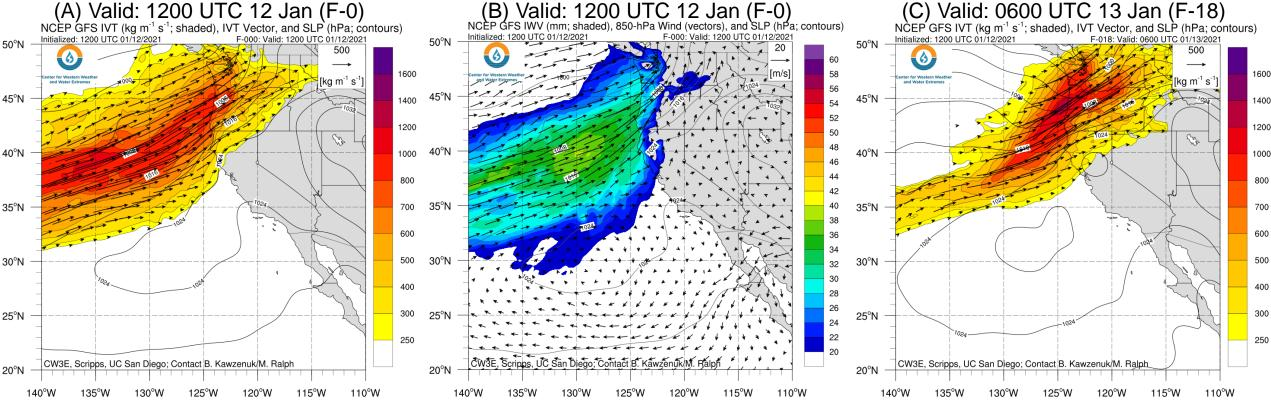
Strong atmospheric river will continue to impact the U.S. West Coast today

- A strong atmospheric river (AR) made landfall across Washington, Oregon, and Northern California late yesterday
- Forecasts of maximum IVT magnitude have increased substantially since yesterdays outlook and the GEFS control
 is now forecasting AR 5 conditions (based on the Ralph et al. 2019 AR Scale) over portions of coastal Oregon
- Some areas in western Washington and northwestern Oregon have already received 3–5 inches of precipitation
- An additional 3–7 inches of precipitation are forecast in the Pacific Coast Ranges and Cascades, with the heaviest amounts expected in extreme southwestern Oregon and northwestern California
- Widespread riverine flooding and landslides are possible in western Washington and Oregon





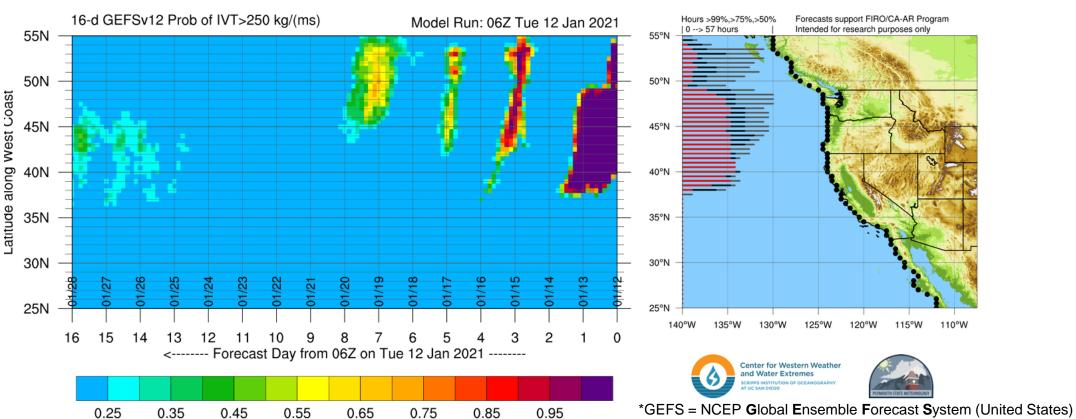
GFS IVT/IWV Analyses and Forecasts



- The 12Z 12 Jan GFS analysis shows the AR currently impacting the Pacific Northwest, with IVT > 800 kg m⁻¹ s⁻¹ over western Oregon (Figure A)
- The core of the AR is characterized by a plume of very moist air, with IWV values approaching 30 mm along the coast of Oregon and northwestern California (Figure B)
- The strongest moisture transport (IVT > 1200 kg m⁻¹ s⁻¹) is forecast to occur around 06Z 13 Jan as a frontal wave intensifies and moves onshore (Figure C)
- The magnitude and orientation of the IVT vectors imply vigorous upslope moisture flux and orographic enhancement of precipitation



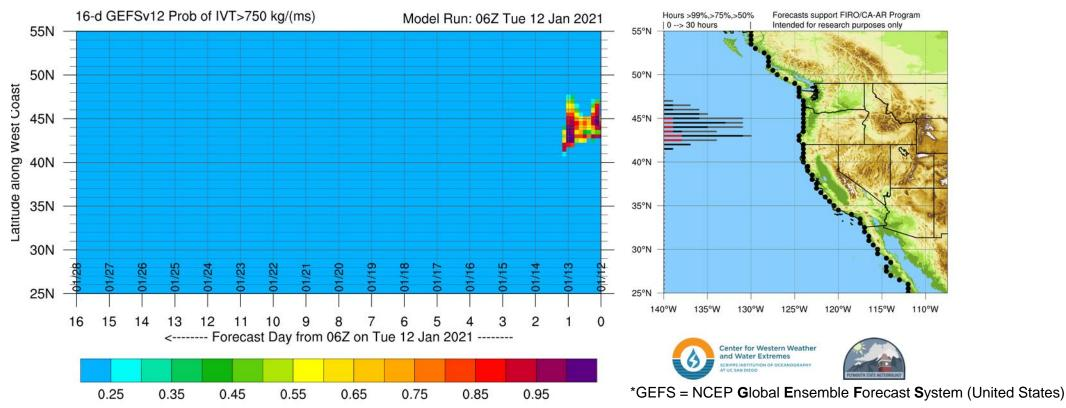
Probability of AR Conditions Along Coast



- There continues to be high ensemble agreement within the GEFS that AR conditions will last until ~12 UTC 13 January over Washington, Oregon, and Northern California
- Ensemble agreement continues to increase in association with an AR that is forecast to impact the Pacific Northwest on 14 and 15
 January
- The GEFS is also forecasting the potential for additional ARs on days 5 and 7, but uncertainty is currently high

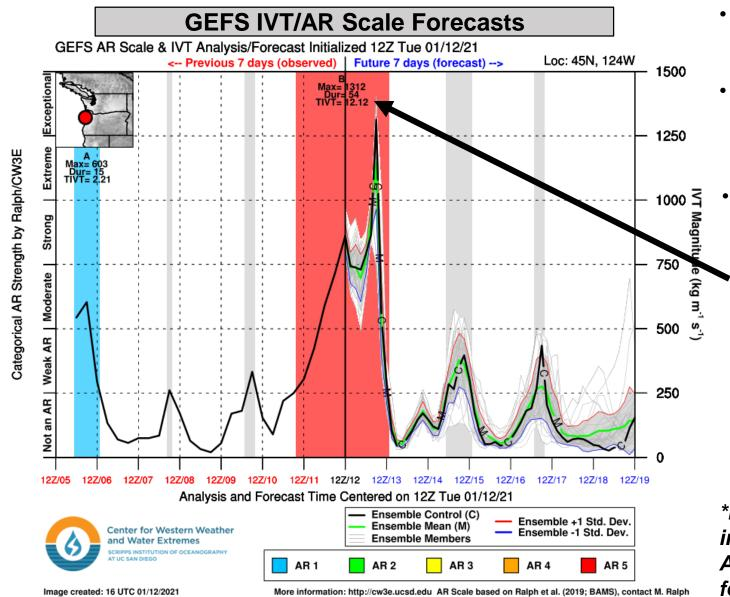


Probability of Strong AR Conditions Along Coast

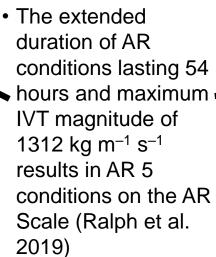


- The probability of strong AR conditions (IVT > 750 kg m^{-1} s⁻¹) over Oregon continues to be high
- There is some uncertainty in how long the strong AR conditions will last with forecast durations ranging from 0 to 30 hours

AR Scale



- The GFS Analysis indicates that AR conditions began at ~9 UTC 11 January and have steadily increased to ~900 kg m⁻¹ s⁻¹ at 12 UTC 12 January over N. OR
- The secondary peak of enhanced IVT magnitudes produced by a mesoscale frontal wave is forecast to reach a magnitude of 1312 kg m⁻¹ s⁻¹ while also extending the overall duration of AR conditions



Init: 12Z Tue 01/12/21 45°N, 124°W Exceptional Extreme Strong 750 Moderate Α 500 X Weak 0 250 Not an AR 48 72

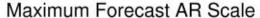
AR Duration (h)

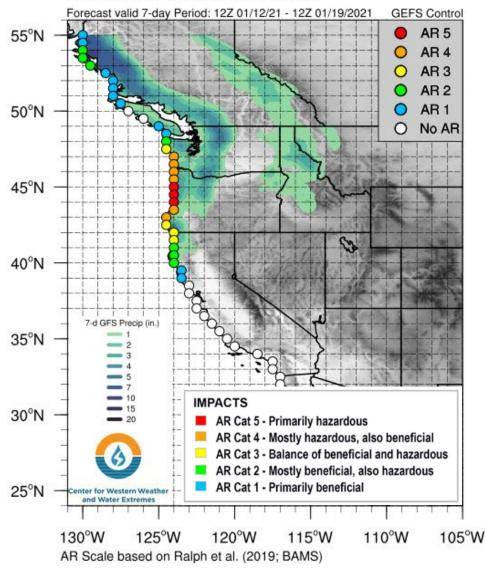
*Letters on the right image correspond to ARs labelled on the left forecast plot

AR Outlook: 12 Jan 2021

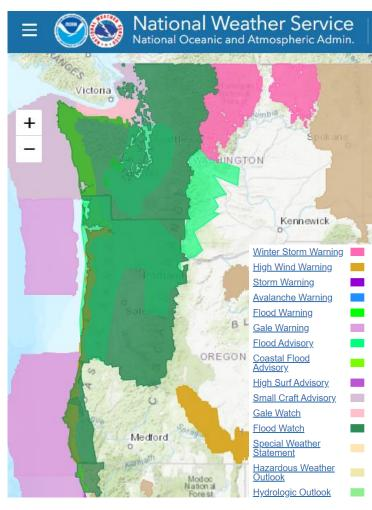
AMBASSADOR™ WEATHER-READY NATION

For California DWR's AR Program





- The GEFS control is currently forecasting AR 5 conditions for Coastal Oregon from 43°N to 45°N leading to mostly hazardous impacts
- Other coastal locations from far Northern California to Washington are forecast to receive AR 3 to AR 4 conditions
- The purpose of the AR Scale is to better communicate the potential risks and benefits that a given AR is likely to bring by characterizing the strength, duration, and potential impacts of an atmospheric river at a specific location
- Multiple ARs in the PNW have led to antecedent conditions that increase the impacts and potential hazards resulting from the AR5 and AR4.
- Some of these potentially hazardous impacts are highlighted by the watches and warnings that have been issued by the National Weather Service (right)
- Visit https://cw3e.ucsd.edu/wp-content/uploads/Two_Pagers/C3WE_A
 Rscale.pdf or refer to Ralph et al. 2019



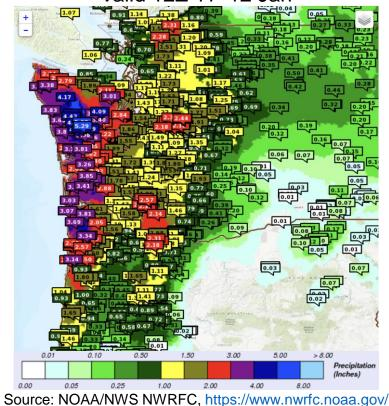
AR Outlook: 12 Jan 2021




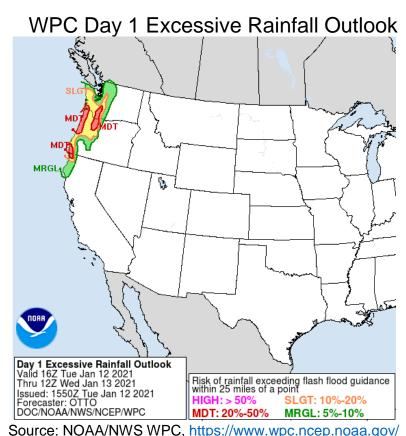
For California DWR's AR Program

Precipitation Impacts
NWRFC 24-h Observed Precipitation:

Valid 12Z 11-12 Jan





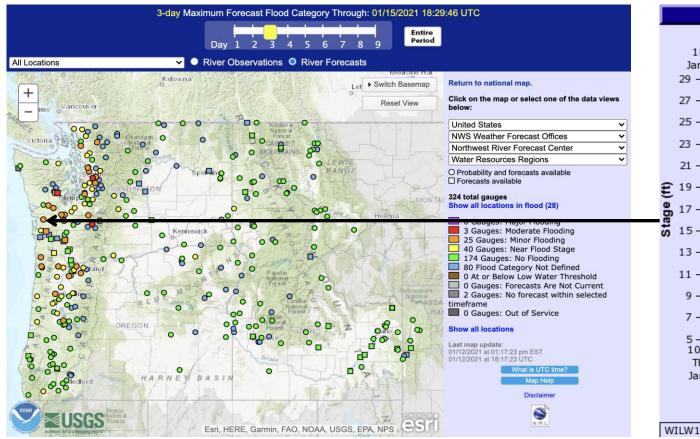


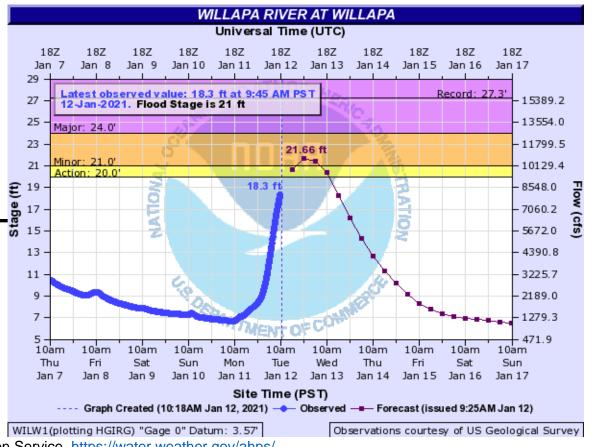
- An estimated 3–5 inches of precipitation has already fallen in portions of western Washington and northwestern Oregon as of 12Z (4 AM) PST) 12 Jan (left)
- The NWS Weather Prediction Center (WPC) is forecasting an additional 3–7 inches of precipitation in parts of the Pacific Coast Ranges and Cascades, with the highest amounts expected in extreme southwestern Oregon and northwestern California (center)
- The NWS WPC has issued a moderate risk of excessive rainfall for portions of the Pacific Coast Ranges and Cascades (right)





Precipitation Impacts





Source: NOAA/NWS Advanced Hydrologic Prediction Service, https://water.weather.gov/ahps/

- Widespread flooding is expected in western Washington and northwestern Oregon during the next 3 days
- The Willapa River (at Willapa, WA) rose about 10 feet between 10 PM 11 Jan and 10 AM 12 Jan
- The Cowlitz River (at Randle, WA) and the Snoqualmie River (near Carnation, WA) are forecast to reach moderate flood stage on 13 Jan

